Bridges between Cultures March 20th 2021



Inca Solar Horizon Events Steven R. Gullberg, USA





Inca Solar Horizon Events

Steven R. Gullberg, Ph.D.

Director for Archaeoastronomy and Astronomy in Culture University of Oklahoma, Norman, Oklahoma, USA

Chair, International Astronomical Union Working Group for Archaeoastronomy and Astronomy in Culture

American Astronomical Society

Fellow of the Royal Astronomical Society



What is Archaeoastronomy?

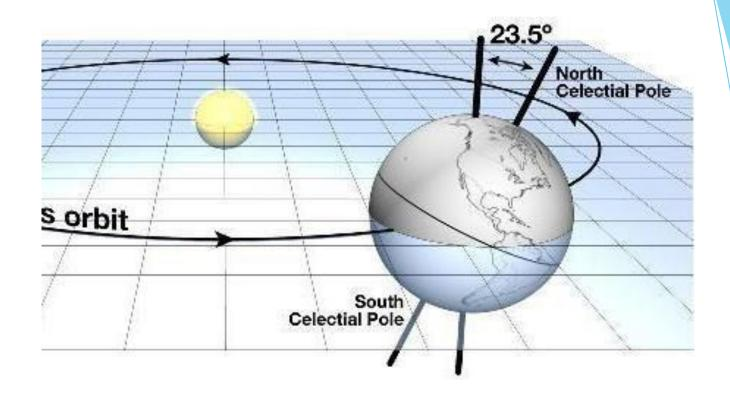
- Archaeoastronomy is the study of astronomy as it was used by ancient cultures.
- Archaeoastronomical studies are interdisciplinary in that they include fields such as astronomy, archaeology, and anthropology.
- They often involve investigating possible astronomical alignments and their cultural associations.

The sun's path during different seasons The path of the sun across the sky varies with the seasons. Around the equinox is the only time when the sun rises due east and sets due west. During summer, the sun rises in the south-east and sets in the south-west, travelling higher and further across the sky. Sun's path: summer solstice Sun's path: equinox Sun's path: winter solstice S During winter, the sun rises in the north-east and sets in the north-west, travelling a lower and shorter path across the sky. theconversation.com

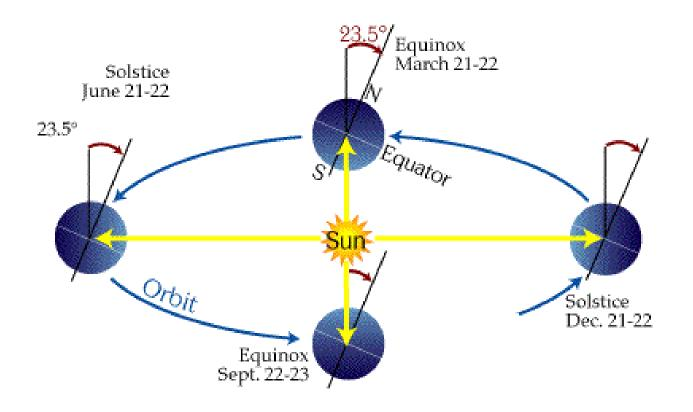
The positions of sunrise and sunset change

December solstice sunrise - summer

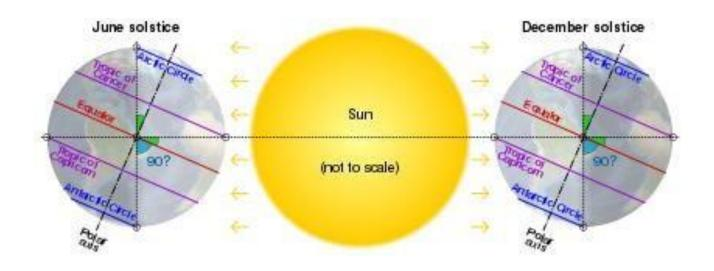
June solstice sunrise - winter



OUR AXIS IS TILTED 23.439 DEGREES



THE AXIS ALWAYS POINTS IN THE SAME DIRECTION




THE SUN ABOVE THE TROPICS


SUN ABOVE TROPIC OF CAPRICORN, EQUATOR, TROPIC OF CANCER



SCIENCE FAIR PROJECT SUNSET IN JUNE



SUNSET IN JULY



SUNSET IN AUGUST




SUNSET IN SEPTEMBER



SUNSET IN OCTOBER



SUNSET IN NOVEMBER



SUNSET IN DECEMBER



SUN ABOVE TROPIC OF CAPRICORN, EQUATOR, TROPIC OF CANCER



Astronomy of the Inca Empire

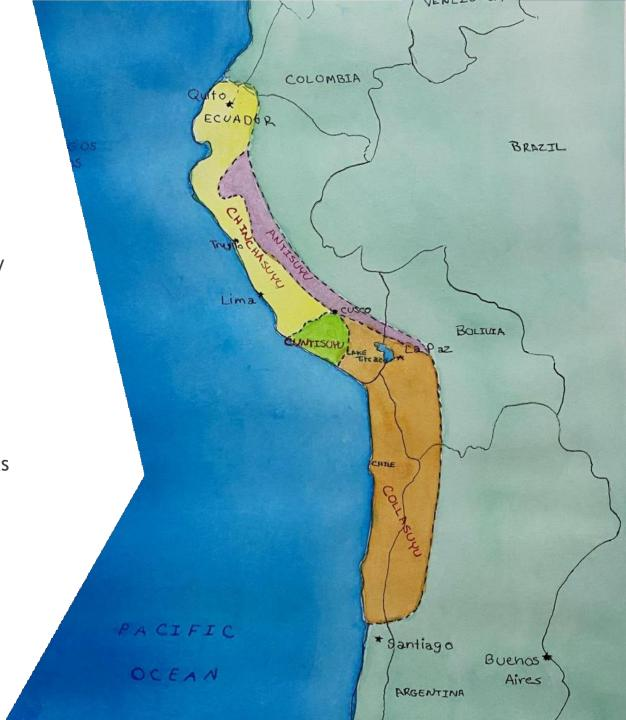


Inca Solar Orientations

Astronomy was an integral part of Andean mythology and creation and was at the very heart of the Incas' religion and agriculture

The Incas proclaimed themselves to be the children of the Sun. They worshipped it and viewed their emperor as being the Sun's direct descendant. The emperor, Pachacuti, his son, and grandson successively built the largest empire ever known in the Americas, 4800 km from Chile to Columbia.

They established armies in fortresses at distant stations with the infrastructure of roads and storehouses that was necessary to support them.



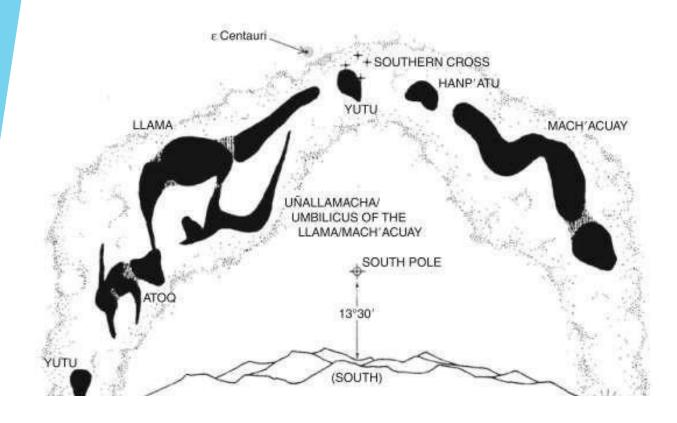
The Incas learned the cycles of solstices and equinoxes and used this knowledge as a key component of their annual crop management activities, as well as for determining dates for religious celebrations.

- Many waqas were orientated to the June solstice sunrise, while others pointed to the Sun at December solstice.
- Light tubes or cave openings allowed altars to be illuminated at specific times while other orientations guide the eye to the horizon on significant solar dates.
- Pillars were set on hills to mark the passage of the Sun on the horizon as a calendar.

Dark 'constellations'

The Milky Way provided visual inspiration for several themes of Inca cosmology. The Incas recognized dark constellations, or the shapes of beings formed by dark clouds in the visible band of the galaxy.

The Incas saw great cosmological characters meant to guide them in their daily lives.



Incan Milky Way

Dark 'constellations'




1)Machacuay, 2)Hanp'atu, 3)Yutu, 4)Yacana, 5)Unallamacha, 6)Atoq, 7)Yutu

Kenko Grande

- Limestone outcropping
- Carved in situ
- Two sucancas (gnomons)
- Effects of light and shadow
- June solstice sunrise
- "The Awakening of the Puma"








Kenko Grande

Kenko Grande



- ► Cave within Kenko Grande
- ► Altar and three stairs
- ▶ June solstice
- ➤ Sunlight climbs the stairs





Kenko Grande


Lacco Southwest Cave

- •Limestone outcropping
- •Light-tube
- Directed at altar
- Crescent moon













Lacco Northeast Cave

- Northeast
 Cave opening
 oriented June
 solstice
 sunrise
- Illuminates altar and cave interior



Southeast Cave Entrance

Lacco Southeast Cave Inner Chamber


- ► Temple of the Moon
- Light-tube/Altar
- Zenith Sun





Lacco Southeast Cave

Waqa 44




- Limestone outcropping
- ► Two carved circles
- Carved seats
- Alignments for solstice and equinox horizon events



Waqa 44

Waqa 44







June Solstice Sunrise



Q'espiwanka Pillars

- Sixteen towers once on Cusco horizon
- ► Beyond Cusco 2 survive near Urubamba on Cerro Saywa
- Mark rising Sun at June solstice when viewed from palace of Huayna Capac
- ► Validate chronicles of Cusco pillars


Q'espiwanka Pillars

The white granite boulder of Q'espiwanka in front of a modern chapel





Q'espiwanka Pillars



Q'espiwanka Pillars




Cerro Unoraqui



- DSSR view from white granite boulder at Q'espiwanka
- View across CerroPumahuachana
- ▶ Pillars on 4377m summit
- North/South alignment




Cerro Unoraqui 4377m/14,360 ft Above Sea Level




The most striking feature when first approaching Ollantaytambo is a magnificent set of 17 stone terraces that ascend the hillside.


The extensive terraces of Pumatillis face out to the rise of the December solstice Sun and, in the opposite direction, face in toward and frame nicely the June solstice sunset

The Incamisana



The horizontal gnomons of the Incamisana








▶On the December solstice at local noon the shadow of one of the gnomons is said to reach down and "insert" itself to fill a carved triangular notch in the base below.

Machu Picchu Region



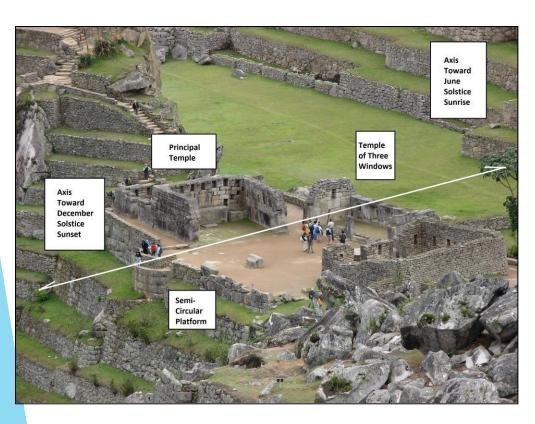
- Llactapata
- River Intihuatana
- Machu Picchu
- JSSR-DSSS Axis
- Equinox Axis

Llactapata, River Intihuatana, and Machu Picchu


Machu Picchu



Sacred Plaza




- Principal Temple
- Temple of Three Windows
- Semi-circular platform
- JSSR-DSSS Axis



The Torreon

Includes a carefully fitted rock wall that includes a window open to the horizon positions of the June solstice sunrise and the heliacal rise of the Pleiades




Machu Picchu Intihuatana and Llactapata




Llactapata Ridge
5 km from Machu
Picchu across
gorge

Llactapata

- Overlooks Machu Picchu
- Oriented for June solstice sunrise & Pleiades rise



Llactapata



Sun Temple Llactapata

- Llactapata Sun TempleOverlooks Sacred Plaza
- ➤ Oriented for June solstice sunrise & Pleiades rise El Niño





Sun Temple Llactapata


June Solstice Sunrise



The River Intihuatana

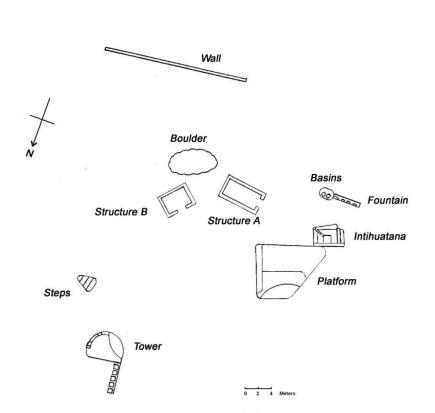


The River Intihuatana



- Urubamba River canyon
- Carved granite
- ►Between Machu Picchu & Llactapata
- ► Platform, steps, fountain, basins, cave
- ► Hiram Bingham 1911

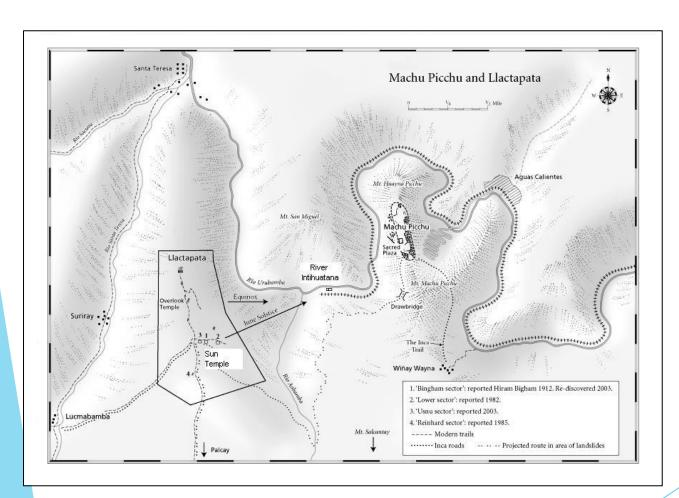
River Intihuatana Sanctuary Plan



- Intihuatana, fountain, basins
- Structures
- Steps
- Tower
- Terraces

Ground Plan of the River Intihuatana Sanctuary

Machu Picchu Region



- Llactapata
- River Intihuatana
- Machu Picchu
- JSSR-DSSS Axis
- Equinox Axis
- Ceremonial Complex

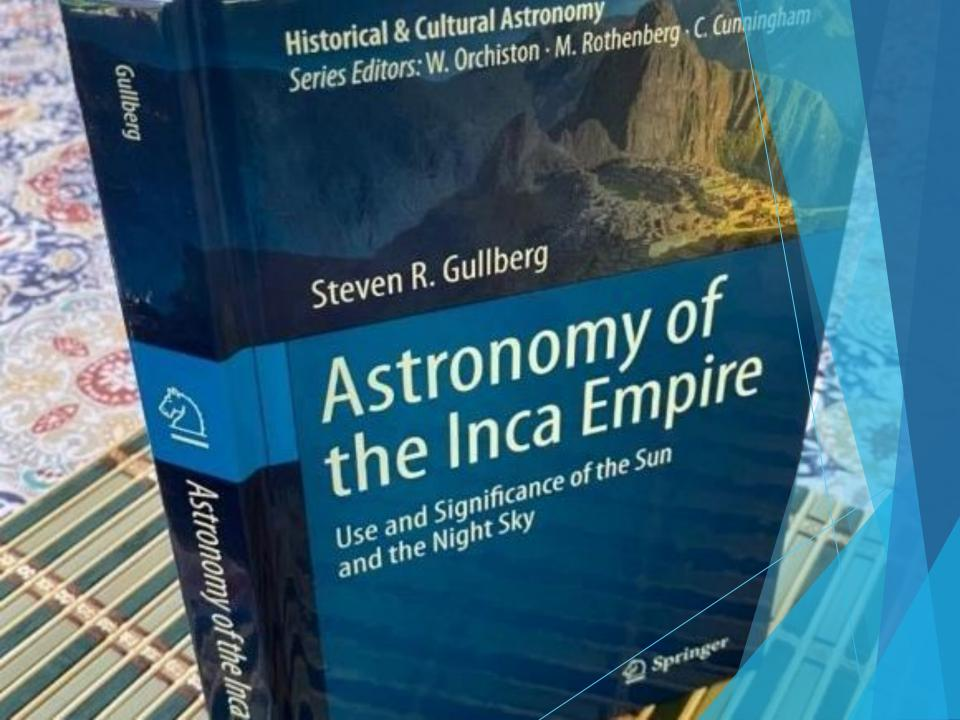
Llactapata, River Intihuatana, and Machu Picchu


Summary

Findings show that the Inca landscape most definitely is filled with examples of astronomy used in their culture. Examples of light and shadow effects throughout the year, especially at times of the solstice, equinox, zenith and antizenith suns, were found at many sites.

Regarding the 8 primary solar horizon events, those at the solstices were most prominent. June solstice sunrise occurred most often, but December solstice sunrise was a close second.

Two of the Inca's primary annual festivals occurred at these two times of the year. Astronomy was thoroughly interwoven throughout Inca society.







Questions?

Email: srgullberg@ou.edu

