### Astronomy in the city

Rosa M. Ros, Juan A. Belmonte, A. César González, Steven R. Gullberg, Akihiko Tomita

International Astronomical Union
Politechnical University of Catalonia, Spain,
Institute Astrophysics Canarias, Spain,
Institute of Heritage Sciences, CSIC, Spain,
University of Oklahoma, USA,
Wakayama University, Japan



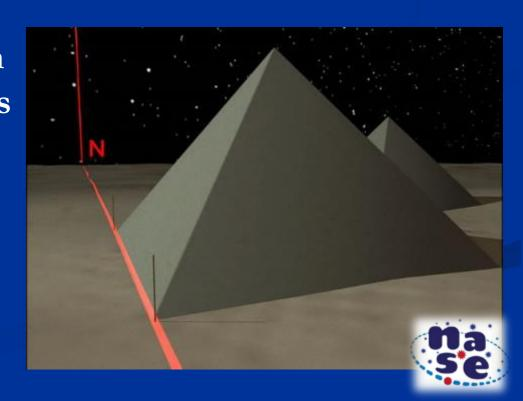
# ORIENTATION OF THE PYRAMIDS Giza, Egypt, Africa 2500 BC



Not all of Egypt's pyramids are correctly oriented; in fact, only a few of the more than sixty well known have a precise orientation.

The pyramids of the pharaohs of dynasty IV in Dahshur and Giza are the best oriented, with errors of 15' or less.

Astronomical alignment of the pyramid of Kefren (around 2545 BC) towards the meridian transit of Megrez and Phecda of the constellation Meskhetyu (The Leg of the Bull), equivalent to Ursa Major partially



### "Imperishable" constellation of the Bull's Leg



Currently Merak and Dubhe indicate the position of the polar at 2° from the pole. Formerly Megrez and Phecda determined the situation of Thuban that in 2787 B.C. which was only 2′ from the pole


The placement of the pyramids responds to religious motivations. The Egyptians believed that the stars disappeared and reappeared, allowed to transcend death. "The ducts of the pyramids face north because there were the stars that never disappeared from the sky, the circumpolar stars, which never died"



Now 2000



Before 2500 BC



Cairo latitude 30°N


The access corridors were built with a slope such that this would facilitate the king's ascension to the northern skies, domain of the "undying stars".



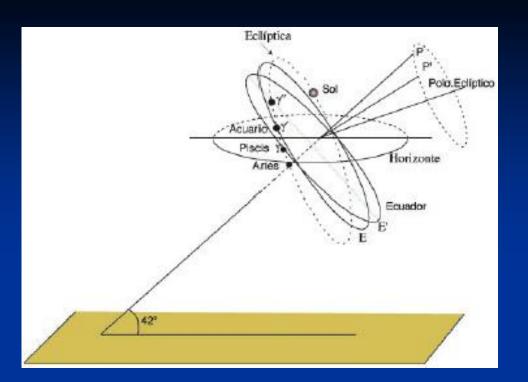
The Sirius star, called Sopdet by the Egyptians, announced the arrival of the flood of the Nile, with its first annual appearance at dawn, the so-called heliacal rising (the first day it becomes visible just before sunrise about July 25th) and this moment of great importance in Egypt.



The star Sirius remained invisible for 70 days, the same time as in the mummification process, the bodies were immersed in natron salts to dehydrate them for 70 days and the body was subsequently removed.

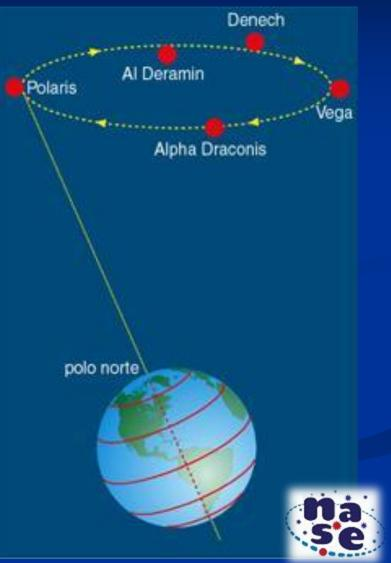






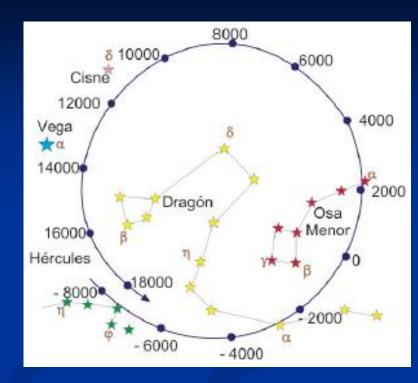
Due to the Precession of the Equinoxes, the point of intersection between the equator and the ecliptic, called the Aries point (because it was in this constellation) has moved to the constellation of Pisces.

## Precession of the Equinoxes



### Precession of Equinoxes

Precession is the motion of change of direction of the Earth's axis of rotation describing in 25776 years a circumference (or 50.29"/year) like a spinning top. The celestial equator also wobbles and its intersection with the ecliptic varies.



Hipparchus observed it between 147 and 127 BC, (about 2000 years ago). Then the point named Aries point (because it was in that constellation) has moved to the constellation of Pisces and the north pole has changed.

50.29" x 2000 = 100580" = approx. 28° a zodiac sign

For example, now the North Pole is on the Polaris of Ursa Minor and 2000 years ago it was Thuban in the Draco.

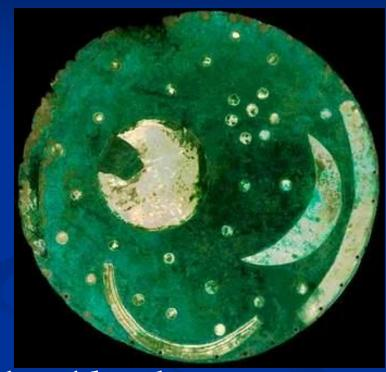


# NEBRA DISK Germany, Europe 1500 BC



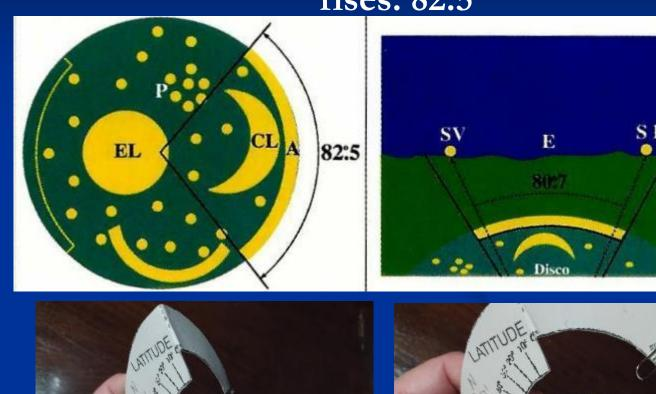
Nebra's disc is a bronze disk, 32cm in diameter and inlaid with gold: 3 arches (one missing), a crescent Moon, one large circle and 30 minor ones.

It is believed that the disc is a representation of the sky: the crescent Moon, the Sun, or the full Moon and stars. There is a group of 7 stars together that is interpreted as the Pleiades.



Nebra's disk may be one of the oldest known representations of heaven. Possibly it was used in ceremonies and rites of the people who inhabited central Europe 3600 years ago.

The two arches on the edge of the disk (one missing) seem to indicate the arc described by the Sun on the Eastern horizon from the Summer and Winter solstices rises: 82.5°






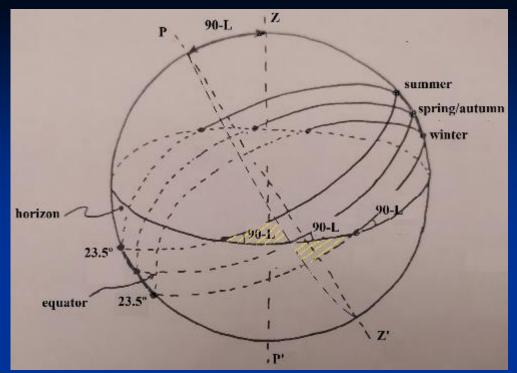


The disk was discovered in 1999 on Mount Mittelberg (near Nebra in Saxony, Germany) with a latitude of 51° N. Mount Mittelberg is rich in Bronze Age archaeological sites. It is accepted that the Disk corresponds to the Unetice culture, existed between 1600 B.C. and 1500 B.C.

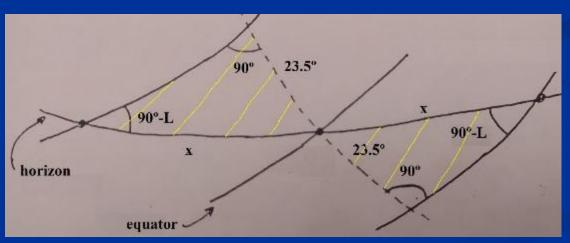
The angular distance between two Solstices at the Equator is 47° but for the latitude in which the disk was found, this angular distance corresponds to 80.7°







### $\sin x = \sin 23.5^{\circ}/\cos L$



Latitude L	Χo
00	23,5°
10°	24°
20°	25°
30°	27°
40°	32°
50°	40°
60°	53°

 $\sin x / \sin 90^{\circ} = \sin 23.5^{\circ} / \sin (90^{\circ}-L)$ 



# ROMAN CITIES Spain, Europe 10 BC



Barcelona was founded by the Roman Empire in the 1st century BC. (it was called Iulia Augusta Faventia Paterna Barcino) on a small hill called "Mons Taber".

The Temple of Augustus was located at the highest point of Mons Taber








Barcino was crossed by the Decumanus maximus (main street with approximate orientation from East to West), and the Cardus maximus (from North to South) which crossed the city.



The Decumanus Maximus (East-West) is easy to find in presentday Barcelona and it is not difficult to calculate its angle to the West 300°-270°=30° and compare the result obtained with the results of professional

archaeoastronomers.



For example, the table summarizes the result of a study carried out by J. A. Belmonte on 270 urban structures and military settlements measured


Declination	Festivity	Zone
+23,5°	Sunset, Summer solstice June, 21st <i>Sol invictus,</i> Appolus	Cartago Nova Mediterranean Zone Galia and Germania
+7°	Sunrise and Sunset March,1st <i>Mars Festivity</i>	Britania, Limes Arabicus Limes Germanicus
00	Equinox March, 21st September, 21st	Iberic origin North of Africa and nest to the East Berberes Group
-23,5°	Sunset, Winter solstice December, 21st <i>Saturnalias</i>	East and West of Rome

Documanus maximum is 30° from the West which in Barcelona (latitude 41°) corresponds to the summer solstice 23.5°

# CHARTAQUI Iran, Asia 200



Chartaqi is a structure consisting of four pillars and four arches supporting a dome. (In plan chartaqi are a square surrounding a cross and a circle).



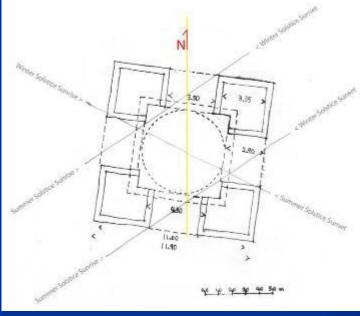


Chartaqi of Niasar (the best preserved)
Temple built by Ardeshir I (180–242 AD)



# Scientific evidence shows astronomical alignment to the solstitial and equinoctial orientations








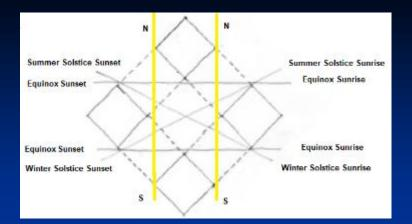





The chartaqi Khaneh-i-Div helps to understand the architectural concept because it was not located in an accessible place but in a better location for equinoctial and solstitial alignments in the mountainous skyline













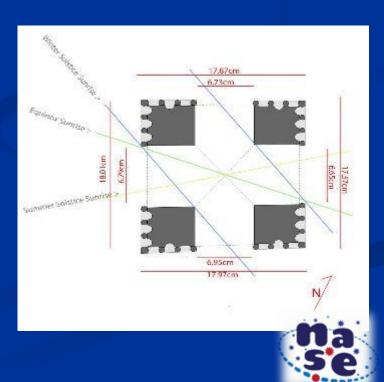
It is possible that the chartaqi are built according to an ancient cosmology that incorporates the symbol of the cross in architecture, which appeared even before the Parthian era, when experimented with dome structures. It looks that Romans borrowed elements from Iranian cosmology and chartaqui too.



Roman coin showing Nero and the Arch of Nero with statue of a four-horse chariot on top. Wildwinds,

The arch of Janus is the only quadrifrons arch preserved in Rome. This arch with four facades marked an important meeting place and crossroads in 4th century BC. Originally the arch supported a penthouse, which was destroyed in the 19th century because the people thought that it was a medieval addition.






# STAR FESTIVAL Malang, Indonesia, Asia 700




#### Buddhist temple, Eng-An-Kiong, in Malang, Indonesia

The weaver princess (the Vega star), daughter of the sky king, married a tough and great cowherd (the Altair star). But, once married, the young couple became lazy. Angry, the king of heaven separated the two lovers with a large river, the Milky Way, and allowed the two to meet only once a year, on the seventh day of the seventh month.



This day, a flock of magpies made a bridge with their wings over the Milky Way so they could meet.

This day, in Japan, wishes are written on small pieces of paper and hung. At night, people search for the two stars with their friends and family.



This story was described in China in 6<sup>th</sup>/7<sup>th</sup> centuries and in Japan in the 8<sup>th</sup> century.

This day, Vega and Altair, they would undoubtedly meet on the Milky Way river.







July 7 corresponds today, according the Gregorian calendar, to August 7, (in Japan July 7 corresponded to a period of rain and now it is arround August 7).





## SANT CLIMENT AND SANTA MARIA DE TAÜLL Spain, Europe 1123




At the Council of Nicaea (325) it was determined that the apse of a church was to the East and the gateway to the West so that the priest would be facing East during the services.

Thus the priest and the participants would be directed towards the East, from where Christ, the Sun of Justice, will shine at the end of time (ecclesiarum situs plerumque talis erat, ut fideles facie altare versa orientem solem, symbolum Christi qui est sol iustitia et lux mundi interentur)

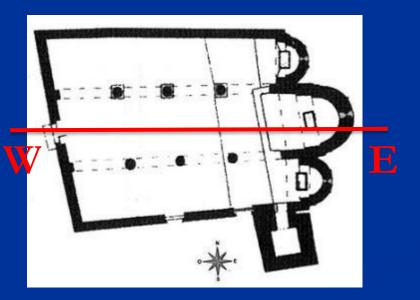







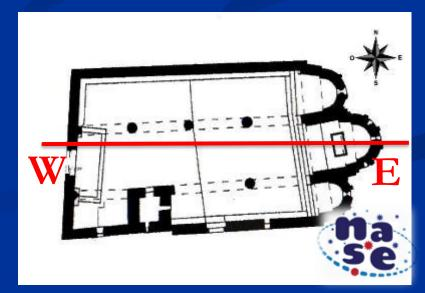


S. Climent de Taüll







Santa Maria de Taüll




On December 10, 1123, Sant Climent de Taüll was consecrated. One day later on December 11, Santa Maria de Taüll was consecrated, after finishing the works and the interior wall paintings.





### Taüll is in the Pyrenees at Latitude 42° N





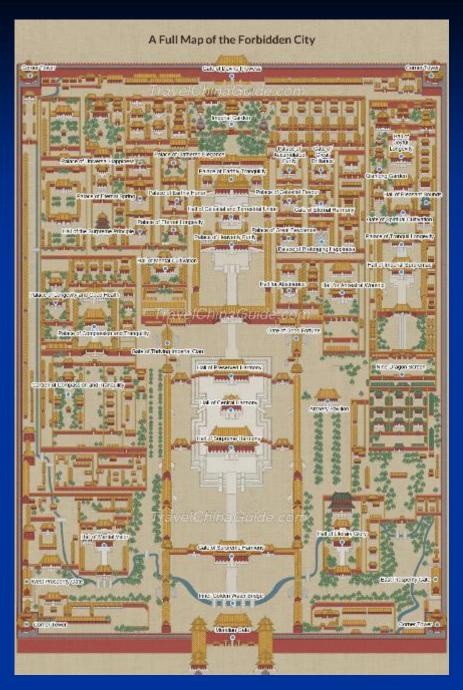
Orion is on the Southern horizon on December 25, at Christmas





## FORBIDDEN CITY China, Asia 1420




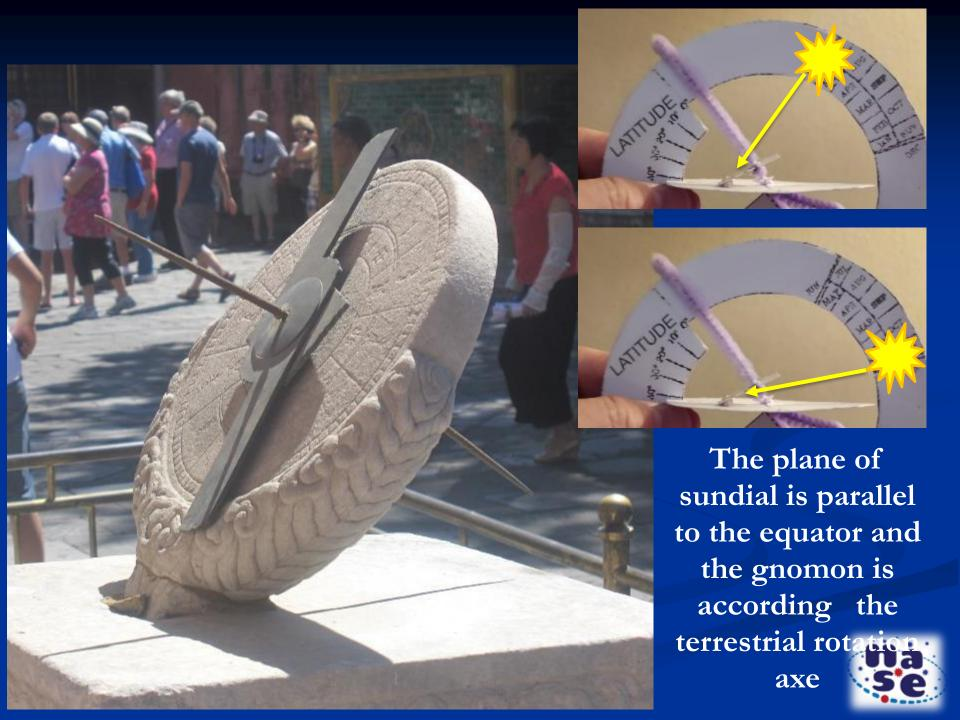


## The full map is oriented North-South according the local meridian.



There is a collection of equatorial sundials aligned with the local meridian





# MONUMENT "Mitad del Mundo" Equador, America 1992



#### Equator Monument in the Equator line

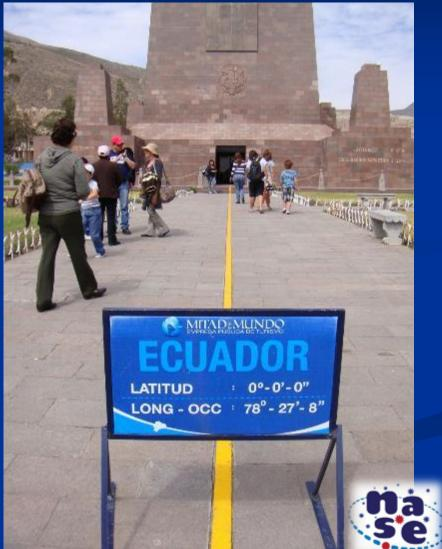




#### Parallel Earth?, with the Equator line on the top



#### The Equator line



#### Parallel Earth? a few weeks after the equinox



There is an error in position !!!!



## CONSTELLATIONS FOR FISHING AND PLANTING Philippines, Asia 2005





### Teruday Lat 7°N



#### **TEDURAY**

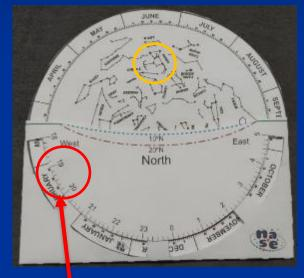
For the Teduray, a group from Mindanao, Orion is called "Seretar", and they consider him a hunter. They see Seretar's body on Orion's belt, his right hand on Betelgeuse, and his left hand on Rigel. The Sword of Orion was interpreted as the itak of Seretar.

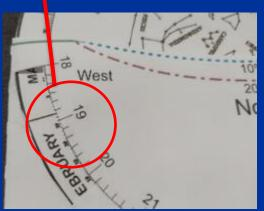





#### Teduray The Sunset is at approx. 18:00h and the night starts at 19:00h

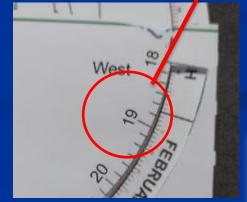
The Teduray use Seretar to know when they can start planting. They call "kemuda" or "riding a horse" to the zenith. They imagine a circle of about 20° in diameter that surrounded the kemuda, which was called "ranga" or "hen's nest". When Seretar enters the ranga, the agricultural season begins.





Orion is at the zenith at 19:00 p.m. at the end of February and the Tedurays begin











#### Tawi Tawi Lat 5°N





In Tawi-Tawi, the Big Dipper is a constellation that resembles a fish trap. They use it to determine good results for fishing. If many stars are seen inside the "cage", then the weather conditions are suitable for fishing.









In Tawi-Tawi another significant part of the Big Dipper is the handle, or in the case of the trap, "the rope". If it was facing East, the Sama believe that the current will be strong.

The handle of the Big Dipper is to the East when the Sun is on the vernal equinox and the Lion is on the Southern horizon at night.





#### SOLAR PANELS Mongolia, Asia 2019



#### With solar panels ... with different orientations?







In Ulaanbaatar ALWAYS the same orientation according the solar path!!





Direction N-S with the inclination = site latitude



#### Best sits in the Bus

#### From Ulaanbaatar to Tsetserleg



### Many Thanks for your attention!

